Automatic Mobile Patrolling Robot for Continuous Monitoring using DVR Algorithm

Kamal Sharma^a, Aman Sharma^a, Rishabh Chaturvedi^a, Anas Islam^a

^aDepartment of Mechanical Engineering, GLA University, Mathura, UP, India Corresponding author^{*}-kamal.sharma@gla.ac.in

Abstract

The basic idea is to construct a mobile patrolling robot for security and monitoring. For an on-demand robotic system, a location aware module provides location information of objects, users, and the mobile robot itself. The probability-based location aware module is modified to handle RSSI measurements with a maximum of calibration. The resultant location calibration module will be more light-weight. In addition, coherent functional global patterns and principal of emergence is introduced into the mobile robot. The use of WSN sensors increases the flexibility of mobile robot. In addition to this, a communication algorithm is designed with minimal overhead for transmitting process request and feed between the robot, WSN, user and server. The location aware module and the message passing algorithm make use of DVR algorithm to compute the distance between the mobile robot and WSN. A fault tolerant feedback control system is programmed to handle fault up to certain extent. The light weight location calibration and communication module is integrated into a current formation mobile robot with intruder detection system having the capability of capturing and transmitting live feed of the area under surveillance to the user's mobile in real time.

Keywords: Location aware system, received signal strength indicator, security robot, sensor network, gossip

1. Introduction

Routine security system needs different confinements and shortcomings. For instance, a security agenize utilizing traditional security system need should dispatch security guards on react will alarms. This makes An high trouble for security agencies, particularly acknowledging a secondary bit about alarms need aid really false alarms and , it typically takes exactly duration of the time for those security watch will achieve those alert area should handle those circumstances.[1] Incredulous time might need generally been lost toward those period those security guards arrive on the scene. You quit offering on that one could reasonably be expected result for such issues is on introduce an extensive amount for security cameras for the guarded range should screen whatever workable abnormal states. However, this result might oblige secondary establishment fetches Also pose security issues. That improvement from the robotic security and screening system for indoor situations for example, such that home, offices, and so forth. Gives addition flexibility should assistance security guards that lower that relative cosset Likewise long as the interest for sufficient security will be satisfied [2]

Many authors sought to research the effect of GO and TiO2 nano particles on efficiency, of the construction of robot structures [3]

For an on-demand robotic system, a location mindful module will be required on give acceptable area information for objects, clients Also of the versatile robot itself. Restriction calculations ought to meet the

ISSN 2515-8260 Volume 7, Issue 4, 2020 prerequisites for Different equipment configurations for example, sign transmission, force requirements, What's more computational multifaceted nature. There are three principle methodologies will accumulate area information: range-free, range-based and more finger printing.[4-5]

Materials that were characterized for nanostructure and morphology of the nano composites GO, TiO2, GO2-TiO2 to demonstrate the shape of the nano particles for the body of robot.[6]

Range-free restriction may be dependent upon those connectivity of the organize. It doesn't require any extraordinary fittings and the content of the messages may be gained through straightforward operations. Extent built localization, on the other hand, estimates that separation between hubs utilizing certain extending strategies. Those separation data might after that a chance to be used to find that position from claiming obscure sensor hubs. Practically range- built restriction calculations embrace those accepted sign quality pointer (RSSI) method with gauge the separation In light of those quality and way passing model of the sign that might have been accepted. Those finger printing approach will be In light of the idea from claiming identikit a specified position Eventually Tom's perusing relying around RSSI information accepted starting with close-by hubs. These methodology employments two phases, a preparing phase, Furthermore estimation stage [7-8]

A specially built sample package, comprising a glass microfiber filter paper supported on a mild steel wire frame, was obtained from the samples or parts of robot [9]

The currently available location-aware solutions, suffer from the requirement of prior parameter training and retraining in different application areas. This makes it very difficult or even sometimes impossible to build up a location aware system in a totally new environment.[10]

2. Existing System

Will succeed confinements posed by uncertainties of RSSI, a novel probability-based approach for estimating area by displaying the RSSI versus separation association with discrete likelihood thickness capacities will be planned what's more utilized. This approach expects on give a direct system for describing diverse circulations without losing sweeping statement. Same time A large portion current methodologies utilization scientific equations with model those RSSI versus separation relationship, this strategy adopts the unique RSSI versus separation information should build its own model. Furthermore, As opposed to utilizing trilateration alternately fingerprint techniques, that area is evaluated toward collecting a likelihood histogram watched from a few reference hubs on a neighborhood likelihood map.[11-12]

This approach wills a chance to be indicated will bring finer tolerance against punctuations and inconsistencies inalienable with those rf sign. It may be likewise flexible since it employments the accessible amount of the RSSI estimations and the organization from claiming ZigBee hubs. This technique first Accept that those areas from claiming constantly on reference hubs need aid as of now known and the RSSI the middle of each pair about hubs might make gained. It holds an alignment period that models those RSSI versus separation association what's more An restriction period that estimates the area utilizing An filtered 2-D likelihood guide.

Those alignment stage estimates the separation between those hubs In light of the RSSI estimation. As

ISSN 2515-8260 Volume 7, Issue 4, 2020

opposed to utilizing a scientific path-loss model, those RSSI versus separation association may be gathered furthermore modeled with an arrangement from claiming likelihood histograms, which records distinctive distances measured under a fixed RSSI. The histogram In speaks to those discrete likelihood thickness work (pdf) of a provided for RSSI esteem.[13-16]

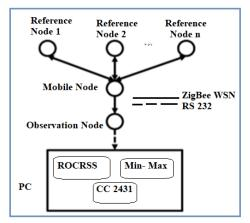


Figure 1: Dataflow in existing location calibration techniques

In the following step, that area of the portable hub is evaluated utilizing those RSSI values measured starting with a few close-by reference hubs. The idea is will apply those 2-D multilateration technique for those assessed pdfs. An trilateration strategy determines the area Eventually Tom's perusing finding the intersections of circles provided for from: 1) the centers of the reference hubs Also 2) separation between the portable hub Also a few reference nodes.

3. Proposed System

For an on-demand robotic system, a location aware module provides location information of objects, users, and the mobile robot itself. A probability-based approach is used to build a location aware system Since the RSSI estimations would took care of for least of alignment by acknowledging logged off alignment estimation of a ZigBee sensor system. Those on-demand robotic framework utilization a probability-based area mindful module will get area majority of the data for objects, users, and the versatile robot itself. The mobile robot makes use of WSN which includes a pyro sensor, infrared sensor and a microphone connected over a ZigBee network with a moving bot. Whenever, the sensor detects any sign of an intruder, it sends the signal to the moving bot. The moving bot gets the location information from the location aware module. The location is computed based on RSSI values. The bot then moves to the area where intruder was detected and transmits the live feed of the area to the user's smart phone and security agency over a Wi-Fi network. Since the WSN is been used here, the flexibility of the mobile bot is increased considerably.

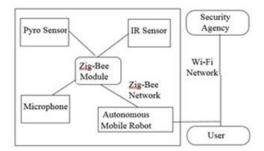


Figure 2: System architecture

ISSN 2515-8260 Volume 7, Issue 4, 2020 In this approach, those inconsistencies frequently seen to RSSI estimations would took care of with a base of alignment. The area mindful framework may be coordinated circuit for an self-sufficient portable robot with three alert sensors to screen abnormal states. In an interruption is detected, those robot promptly moves of the area and transmits scene pictures of the client progressively. Those indicator questionable matter is took care of by settling on those sensor hubs restricted since those RSSI estimations need aid took care of for base of alignment by recognizing logged off alignment estimation of a ZigBee sensor organize without bringing under account the past RSSI qualities.

The entire communication is done using a gossip protocol. Gossip protocol proves handy in scalable systems for communication since it's inspired by the way that gossiping propagates messages in a network and disseminate content through a network based on periodic exchanges of data with random members of the network.

The specific problem that is being addressed here is the overhead when the sensor nodes are localized. Furthermore, the position of the reference node is utilized by saving and sending It of the versatile hub in the restriction stage. That area mindful calculation might afterward make performed on the ZigBee module toward taking under attention much the past RSSI qualities. Its intended will capacity robustly Also effectively. Every hub of the framework will be obliged with occasionally return majority of the data for a amount from claiming its companions. Those decision about which companions hubs impart with, will be significant with how data gets disseminated through the organize.

Theoretically, a hub Might haphazardly select a subset for every last one of accessible hubs in the system. To practice, however, this is not attainable since it might oblige each hub should store a finish organize participation table which may be unreasonable with store Also support. With the goal the companion testing skeleton for [JGKS07] will be viewed as the place each hub Rather supports a generally little neighborhood participation table giving a fractional perspective of the organize which may be occasionally updated utilizing a gossiping technique.

In addition to this, the secondary objective is the optimization problem, which minimizes the overhead of location calibration by using DVR algorithm.

4. Results & Analysis

The recommended system might have been analyzed to execution what's more overhead with existing area calculation strategies. Those bring about shortages about execution Investigation is imagined in the structure for chart will give acceptable an acceptable knowledge on the upgrades attained. This dissection might have been conveyed crazy on the Emulating metrics: throughput, neglected task, equitability index, effectiveness Also message conveyance cosset. The resultant values may be tabulated.

Metric	2	4	6	8
Scale				
Throughput Ratio	.552	.558	.563	.692
Failed Task Ratio (%)	27.2	28.6	29.8	21.7
Efficiency	.58	.57	.56	.72
Faimess Index	.542	.558	.651	.668
Message Delivery Cost	.470	.506	.528	.591

The tabulated values are graphically plotted below for comparison of the existing and the proposed system.

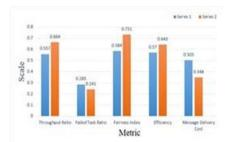
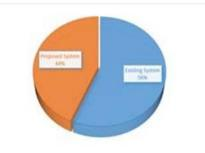


Figure 4: Performance analysis of proposed system vs existing system

The overhead reduction achieved for computing the location based on analysis result, is visualized using a pie chart.



The values and the graph proves that this system is more efficient than any existing location calibration techniques based on the ground of fairness, adaptability, scalability and minimal cost for communication and calibration and has minimal computational overhead.

5. Conclusion

This entire work is based on creating a light weight communication and location module to provide location information using RSSI measurements with offline and online calibration and previous RSSI values. Technically speaking, the solution is to use the position of the reference node by saving it in a matrix and sending it in the localization phase whenever needed to compute the location information. The Location aware computation can then be performed on ZigBee module by including the previous RSSI values. The computational overhead of location and communication module has decreased from 56% to 44%. The overall efficiency of the proposed system has increased to 64.3% where as that of existing system is at an average of 57%. Furthermore, the overall delivery cost has being reduced considerably from 50.3% to34.8%.

6. References

- Y. G. Kim, H. K. Kim, S. H. Yoon, S. G. Lee, and K. D. Lee, "Home security robot based on sensor network," in Proc. SICE-ICASE Int. Joint Conf., 2006, pp. 5977–5982.
- [2] R. C. Luo, T. Y. Lin, and K. L. Su, "Multisensor based security robot system for intelligent building," Robot. Autonom. Syst., vol. 57, no. 3, pp. 330–338, 2009.
- [3] A Kumar, K Sharma, AR Dixit A review of the mechanical and thermal properties of graphene and its hybrid polymer nano composites for structural applications, Journal of materials science 54 (8), 5992-6026.
- [4] G. Zanca, F. Zorzi, A. Zanella, and M. Zorzi, "Experimental comparison of RSSI-based localization algorithms for indoor wireless sensor networks," in Proc. Workshop Real-World Wireless Sensor Netw., 2008, pp.1–5.
- [5] C. Liu, T. Scott, K. Wu, and D. Hoffman, "Range-free sensor localisation with ring overlapping

based on comparison of received signal strength indicator," Int. J. Sensor Netw., vol. 2, nos. 5–6, pp. 399–413.2007

- [6] K Sharma, M Shukla, Three-phase carbon fiber amine functionalized carbon nanotubes epoxy composite: processing, characterization, and multiscale modeling, Journal of Nanomaterials 2014
- [7] A. Savvides, H. Park, and M. B. Srivastava, "The n-hop multilateration primitive for node localization problems," Mobile Netw. Applicat., vol. 8, no. 4, pp. 443–451,2003.
- [8] K. Langendoen and N. Reijers, "Distributed localization in wireless sensor networks: A quantitative comparison," Comput. Netw., vol. 43, no. 4, pp. 499–518,2003.
- [9] K Sharma, KS Kaushalyayan, M Shukla, Pull-out simulations of interfacial properties of amine functionalized multi-walled carbon nanotube epoxy composites, Computational Materials Science 99, 232-241
- [10] L. Gogolak, S. Pletl, and D. Kukolj, "Indoor fingerprint localization in WSN environment based on neural network," in Proc. IEEE 9th Int. Symp. Intell. Syst. Inform., Sep. 2011, pp.293–296.
- [11] S. H. Fang and T. N. Lin, "Indoor location system based on discriminant- adaptive neural network inIEEE nvironments," IEEE Trans. Neural Netw., vol. 19, no. 11, pp. 1973–1978, Nov. 2008.
- [12] V. Ramadurai and M. L. Sichitiu, "Localization in wireless sensor networks: A probabilistic approach," in Proc. Int. Conf. Wireless Netw., Jun. 2003, pp. 275–281.
- [13] J. Graefenstein and M. E. Bouzouraa, "Robust method for outdoor localization of a mobile robot using received signal strength in low power wireless networks," in Proc. IEEE Int. Conf. Robot. Autom., May 2008, pp.33–38.
- [14] R. Vaughan and J. Andersen, Channels, Propagation and Antennas for Mobile Communications, Institution of Electrical Engineers, London, U.K.,2003
- [15] H. Cho, M. Kang, J. Park, B. Park, and H. Kim, "Performance analysis of location estimation algorithm in ZigBee networks using received signal strength," in Proc. 21st Int. Conf. Adv. Inform. Netw. Applicat. Workshops, 2007, pp.302–306.
- [16] K. Lee, A. Oka, E. Pollakis, and L. H. Lampe, "A comparison be- tween unscented kalman filtering and particle filtering for RSSI-based tracking," in Proc. 7th Workshop Positioning Navigation Commun., Mar. 2010, pp.157–163.